### THE VIEW FROM KEW



UAV's (aka drones) in pursuit of plant conservation and science. Real world experiences

### JUSTIN MOAT & TIM WILKINSON

J.Moat@kew.org



http://www.kew.org/gis/






## THE VIEW FROM KEW



- ~ 300 Scientists
- Across 2 sites, 3 labs and 8 Science Departments





## What will be Covered

- Why
- Equipment
- Where
- Issues
- Two example projects



## Why are we using UAV's

#### Coverage and speed

- We can cover 10km2 in 30 minutes.
- NB In simple dry forest it can take about 4 hours to survey very tree 0.1% of this
- Within reason we can put the UAV up when we like (i.e. after rains, or seasonally or different times of the day)

#### Accessibly

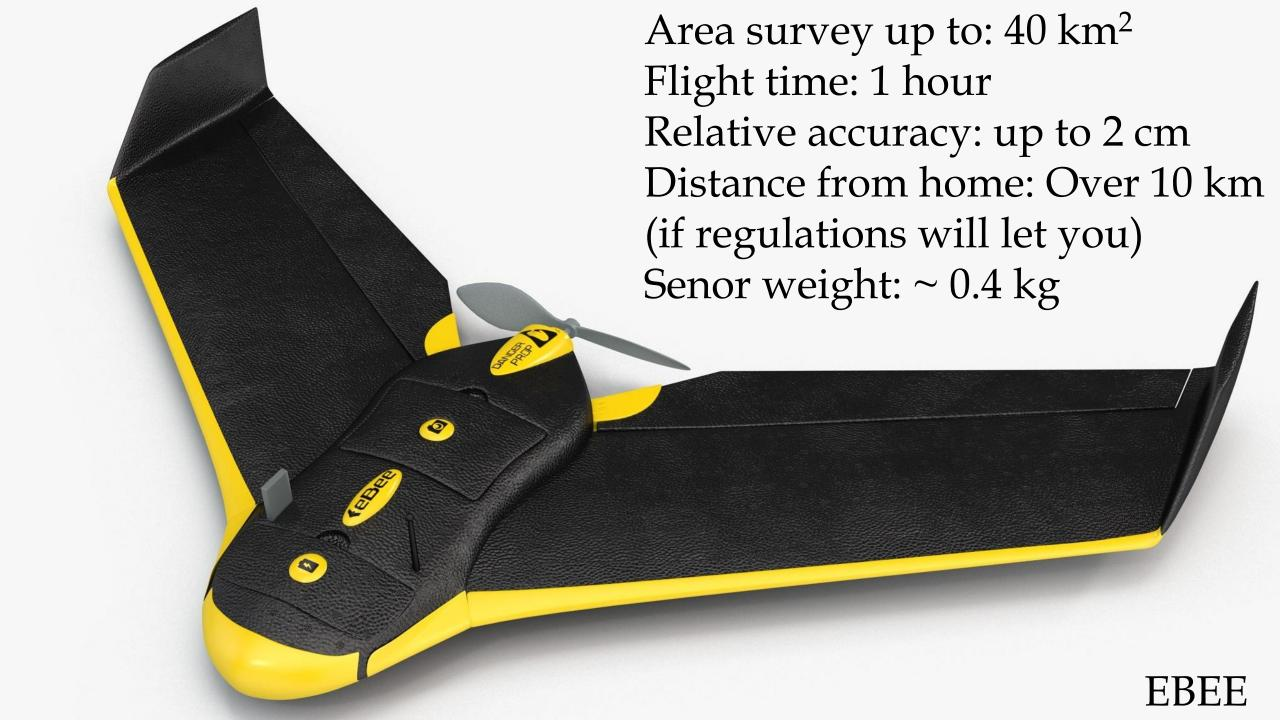
- We can get at areas which are inaccessibly or at least very hard to get to on the ground
- NB It can take 1 hour just to walk/hack 250m through dry vegetation in the Cayman island

#### Cost savings

- Much cheaper than Aerial surveys
- \$33 per km2 for archived satellite imagery

#### Flexibility

- We can fly to our needs (i.e. height overlap)
- We can tweak for our own sensors or plug in manufacturers
- Below cloud (sometimes!)
- 3D Data

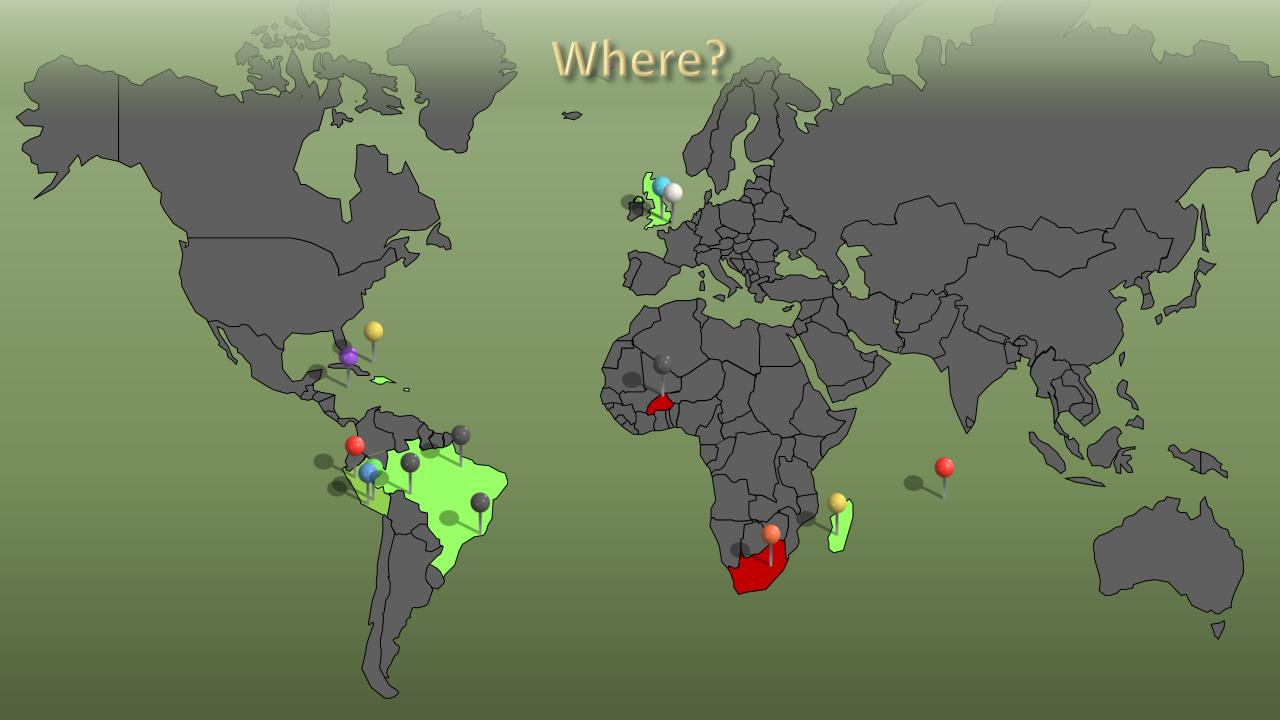




## DJI Matrice 600pro



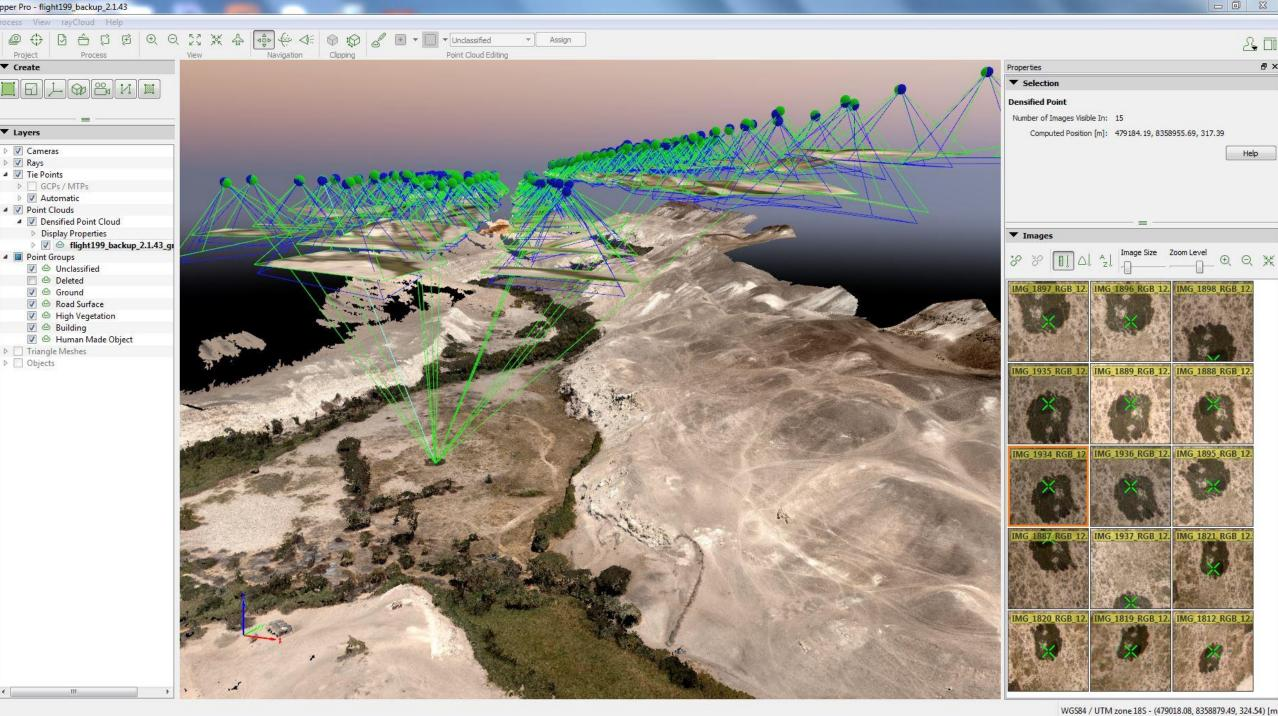
Area survey up to: < 0.8 km<sup>2</sup>
Flight time: ~20-30 minutes
Accuracy: up to >3 cm
Distance from home: ~ 0.5 km
Senor weight: < 6 kg





## Regulations and Issues by Country


Country/Issue	Permissions	Customs	Regulations	Obstacles/Issues
UK Wakehurst place (testing and research only)	Land owner and within regulations	n/a	500/120 Within sight only	Grass houses, public access
UK - Kew	Within Heathrow flight path. CCA approval needed	n/a	_	Grass houses, public access
Peru	None needed, but Land owners permission given	20% of value and permission to import (\$2000 deposit and 4 days to get paperwork)	None	Birds of prey, <mark>Magnetite</mark> , <mark>down</mark> drafts
Cayman Island	CAA, permission give, owners permission given	Lener from Darmers	Given, but not 500/120 has come in	Landing, weather conditions, Birds of prey
Burkina Faso	<b>Insurance refused</b>	-	-	-
Turks and Caicos Islands	CAA	Declaration	None, but now 500/120 Within sight only	Landing, weather conditions
South Africa	CAA Refusal	-	-	-
Brazil	Register Drone online	Declaration and check in and out of country	500/120 Within sight only	Heat
Chagos archipelago	BIOTA, UK and USA millary	Impounded in Bahrain, recovered on connecting flight	500/120 Within sight only	Birds and landing
Madagascar	None needed, but Land owners permission given	None	None, at time, now licenced	Landing, <mark>altimeter issues</mark>

## Peru









# Brazil





